


GPS LOCATIONS OF MAJOR INFRASTRUCTURE FACILITIES IN MYSORE TALUK

K.R.NAGARA
TALUK



Scale : 1 c.m = 0.5 K.m



















MANDYA DISTRICT

T.NARSIPUR
TALUK

MYSORE
CITY

HUNSUR
TALUK

LEGEND

-  Gram panchayath Office
-  Hand Pump - Working (under Govt. scheme)
-  Hand pump - Non-working (under Govt. scheme)
-  Piped water Supply scheme (Working)
-  Piped water Supply Scheme (Non-working)
-  Mini water supply scheme (Working)
-  Mini water supply scheme (Non - working)
-  Overhead Tank (Working)
-  Overhead tank (Non-working)
-  Anganavadi
-  Hostel
-  School
-  College
-  Munduvarike Sikshana Kendra
-  Library
-  Primary Health Centre
-  Ayurvedic Hospital
-  Veterinary Hospital

NANJANGUD
TALUK

H.D.KOTE
TALUK